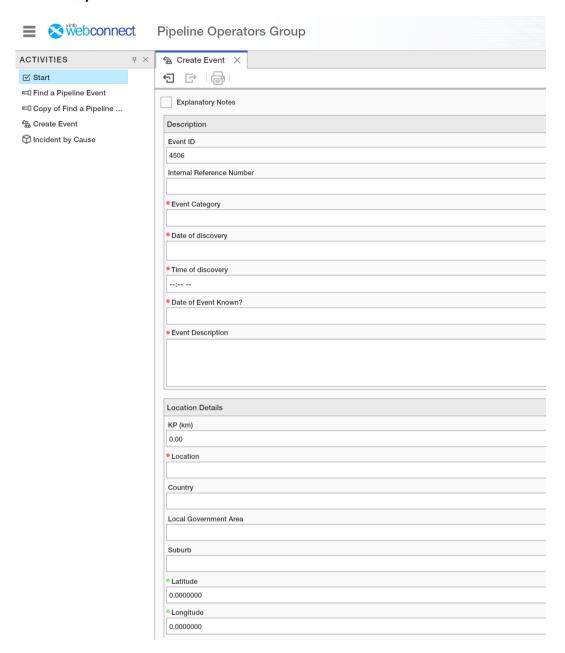
Near Miss / External Interference:



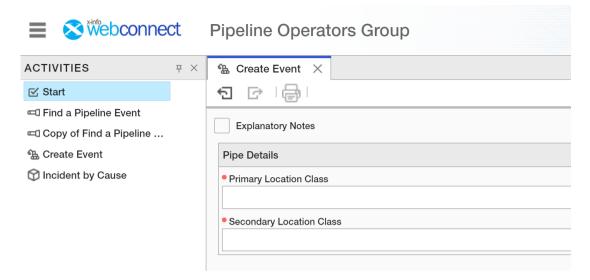
Drop down lists for this page:




Drop down list revealing additional field:



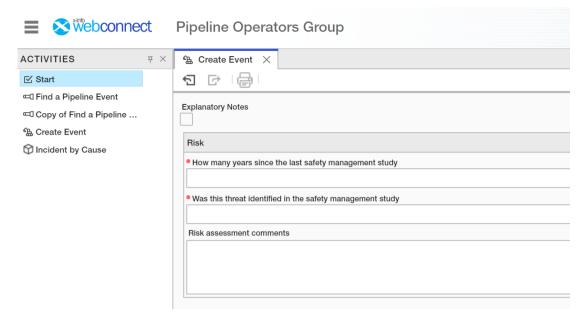





Drop down lists for this page:







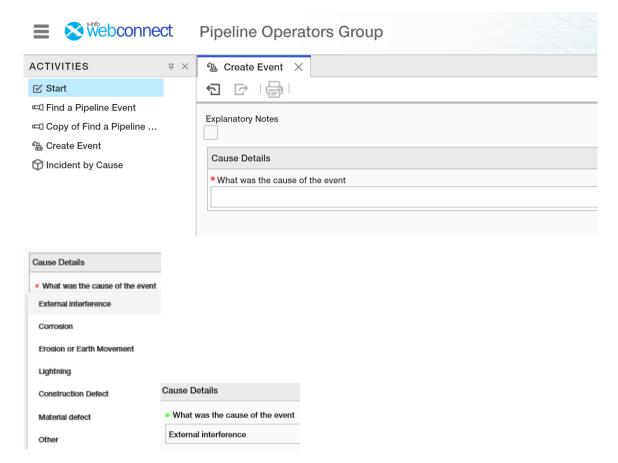
Drop down lists for this page:



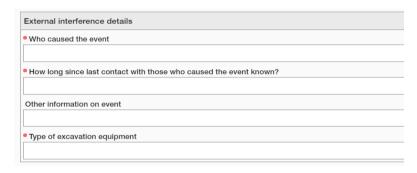
Drop down lists revealing additional fields:

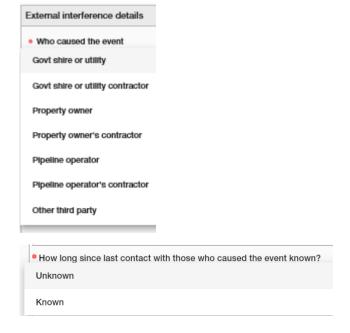






When "External Interference" is selected the following additional fields appear:







External Interference Protection					
Nearest Marker Post (m)					
Patrol Frequency (days)					
Marker Tape					
Protective Slab or Encasement					
Fenced Off					
Crash Barrier					
Land Ownership					
How long ago was the last contain	ct with the landowner / land occu	upier (years)?			
One Call Service / DBYD Used					
One can dervice? But to osed					
Did the event result from a new la	and development?				
Marker Tape					
Yes					
No					
Unknown					
Protective Slab or Encasement					
Concrete slab					
Polymer slab					
	Protective Slab or Encaseme	ent			
Other	Other				
Unknown	Protective Slab or Encasemen	t Other			
None					
 Fenced Off 					
Yes					
No					
Crash Barrier					
Yes					
No					
Land Ownership					
Crown / Public Open Space					
Government (restricted access)					
Freehold (Private)	 Land Ownership 	 Land Ownership 		 Land Ownership 	
Road reserve (crossing)	Road reserve (crossing)	Road reserve (parallel)	Position in road	Other	
Road reserve (parallel)	Position in road	 Position in road 	Under road surface	Land Ownership Other	
7 11			Elsewhere in road reserve	-	





